LT140Graz (AT)

REPAIR AND CARE

Atop Gösting ruin muntain the iconic ruin of Gösting Castle is slowly being consumed by the natural elements. Our proposal seeks to liberate such ever-changing natural forces responsible for shaping the landscape upon which the city rests. We aim to redefine Gösting as a place that prioritises care to promote working with nature to enable an ecological approach to future development and renewal.

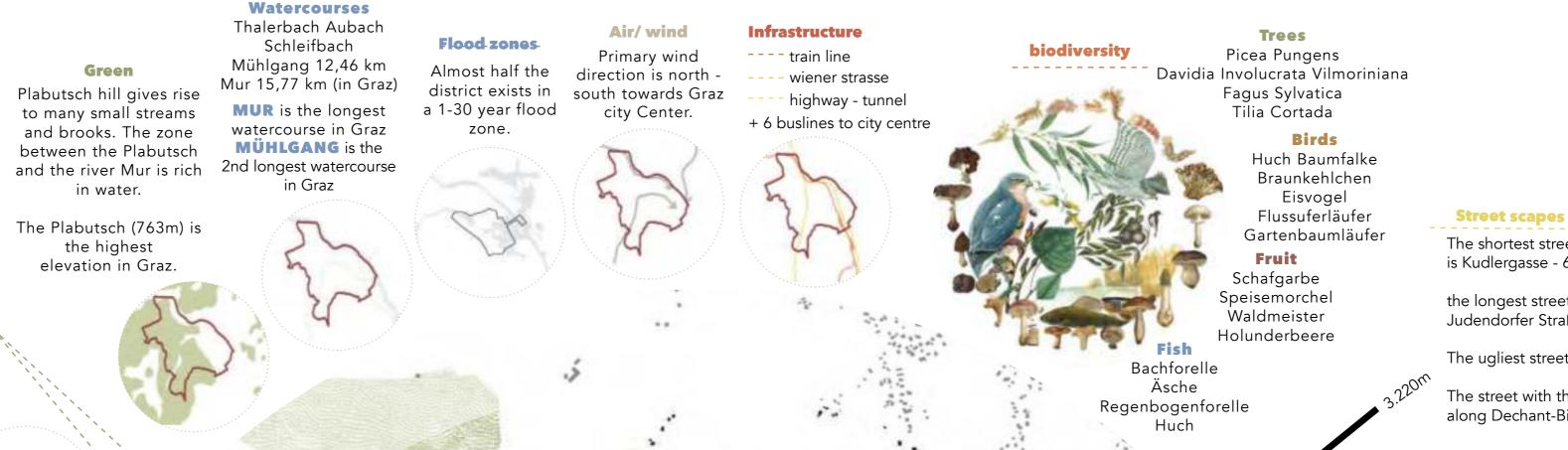
'EMBED AN ENVIRONMENTAL APPROACH

To cultivate a collective ecological consciousness and nurture a sense the area will result in a range of new social spaces where people coof environmental responsibility, actions will be taken to uncover, exist and engage with nature through everyday life. This will occur by protect and celebrate Gösting's eco-systems, waterways, landscapes & connecting the urban and wild forests, enhancing biodiversity links, and biodiversity. Giving priority to addressing the natural systems impacting implementing sustainable water management practices.

A STRATEGIC RESPONSE TO RENEWAL IN GÖSTING

We have developed the following sequential themes that have informed our process of investigation and define the proposed implementation strategy for shaping Gösting in the upcoming decades. Led by an environmental approach it results in a vibrant and inclusive place for all.





Protection Area

Significant species of trees documented in areas around the Jungfernsprung and Ruine Gösting. Two trees in Gösting listed as "Nature Monuments".

(The 'Pyramideneiche" at Schloss Gösting and the Tilda cortada close to the Mur)

> Bird protection Area Weinzödl

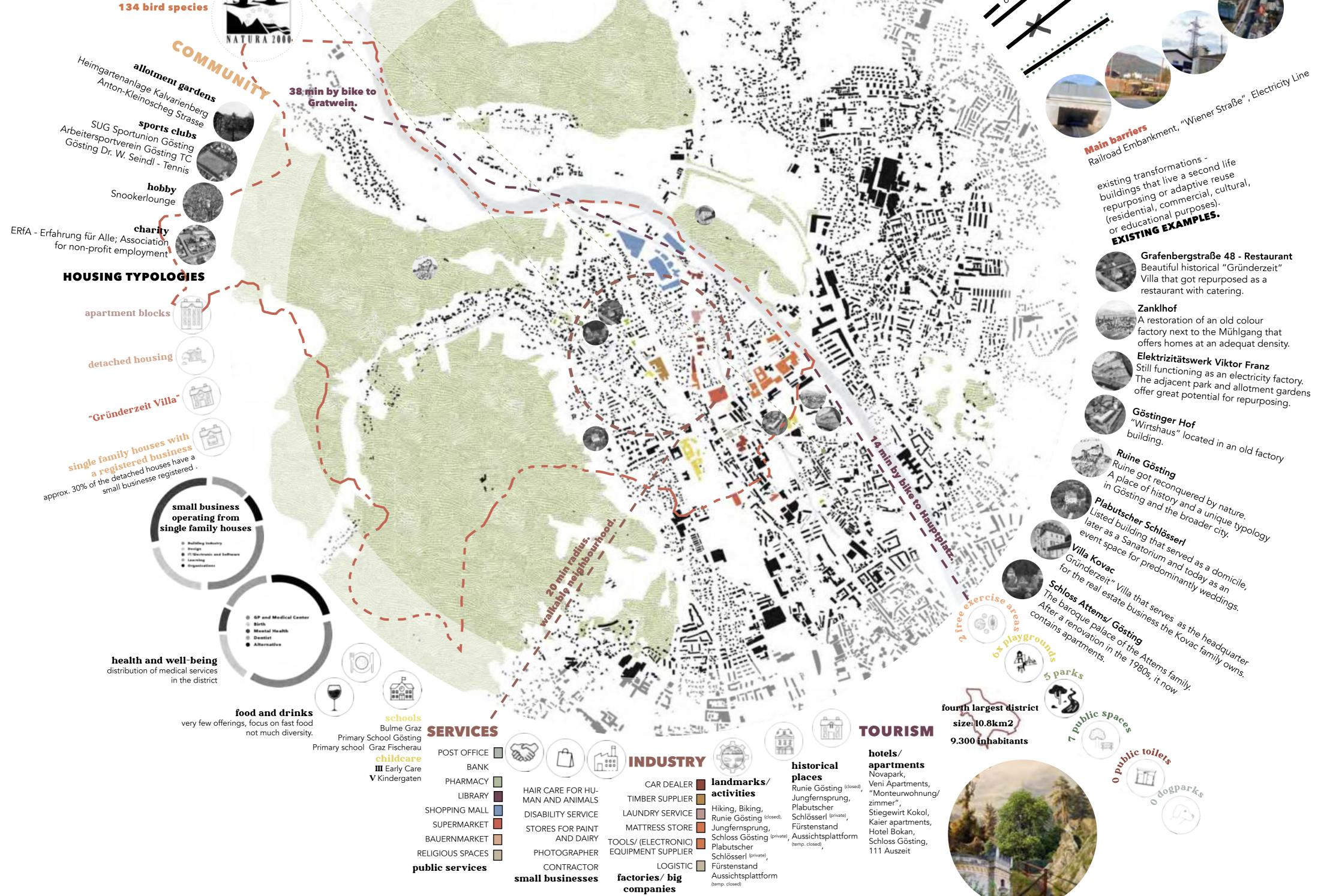
The shortest street in Gösting is Kudlergasse - 60m long

the longest street is Judendorfer Straße - 3.220m

The ugliest street is Wiener Straße

The street with the most trees is the alee along Dechant-Binder Anlage.





CLIMATE & FLOOD RISKS

CONNECT THE CHAOTIC

CELEBRATE WHAT'S GREAT

AN EVOLVING THE ECONOMY

THE PERI-URBAN MINDSET

AN INVITING IDENTITY

The natural environments of Gösting are the areas greatest assets and similarly pose the most significant future risks. A rapidly changing climate necessitates that mitigating such risks be crucial, particularly as almost half the district is located in a 1-30 year flood zone.

Immediateeffortsareneededtoreduceimpervious surfaces, widen waterways and increase planting, particularly along waterways, to enable greater rates of natural evapotransporation and reduce overall risk of flood.

Likewise caring for important areas of biodiversity from along the Mur through to the surrounding mountains will assist in cooling and providing publc realm. fresh, unpolluted air to greater Graz region.

Currently as the fourth largest district in Graz, Gösting offers it's residents almost everything required to operate as a successful 20 minute neighbourhood. The area contains a considerable range of health, education and childcare services as well as a diverse range of industry and employment opportunties. However, it experiences a very fragmented urban form that remains extremely reliant on cars.

Better connections are required across the suburb to promote increased use of active and public transport, to deprioritise car usage, connect the community and enhance the experience of the

Gösting's Genius Loci is shaped by its historically significant architecture and landmarks. Notably the "Ruine Gösting" area, the "Jungfersprung", a number of historic villas and expnsive natural surroundings. The district is embraced by picturesque landscapes, including rolling hills, lush forests, and many tranquil watercourses. The district is experiences a strong sense of local pride, with active associations, that are mainly centered around sports, fostering a sense of belonging for many of its residents.

Many notable are either not accessible to the public or require significant repair. Efforts could be made to improve the celebrated elements and make them inclusive to the entire community.

A wide number of well-established businesses exist within Gösting. They range in size from a number of large industrial sites to a significant amount of businesses that operate from home. Renewal presents an opportunity for the existing economy to develop through providing not only a new centrally located, fine-grain retail and hospitality tenancies but also office or coworking spaces that could see businesses evolve from working from home to having a more public facing position in the community. Collaborative places that offer business coaching, spaces for meetings, and shared office equipment could provide opportunities for the busniess community of Gösting to better develop and thrive.

The infrastructure, lifestyle and character of Gösting is greatly defined by it's peri-urban form. Unlike any other area in Graz, this sprawling urban form has remained very static, experiencing little growth in the last three decades. A shift is required to address the existing periurban mindset to see a collective community and environmentally focused mentality replace one that is private, individual and car dependant. Encouraging the development of a vibrant central activity district at the heart of the district that reflects local needs and achievements will additionally assist in a more self-sustainable community and provide a better balance between

urban amenity and rural tranquility.

In order for Gösting to become a welcoming place, loved by its residents and visitors an identifiable and welcoming identity should be developed to better promote the village. Traditionally, the area was reknowned for it's history of craftsmenship. Such stories are not outwardly refelcted through existing primary industries. This history could be better celebrated to attract people to visit to learn woodworking, pottery, or painting? Enabling easy, safe and accessible transport connections throughout the district is important. Whether arriving by riding along the Mur or taking the by tram Gösting should ultimately become a fantastic, walkable destination.

LT140Graz (AT)

ESTABLISH SUSTAINABLE CONNECTIONS


IDENTIFY GROWTH OPPORTUNITIES

By leveraging the implementation of the proposed Transportation Hub Dynamic and interesting public spaces will be oriented along water goods, knowledge, energy and waste can be established.

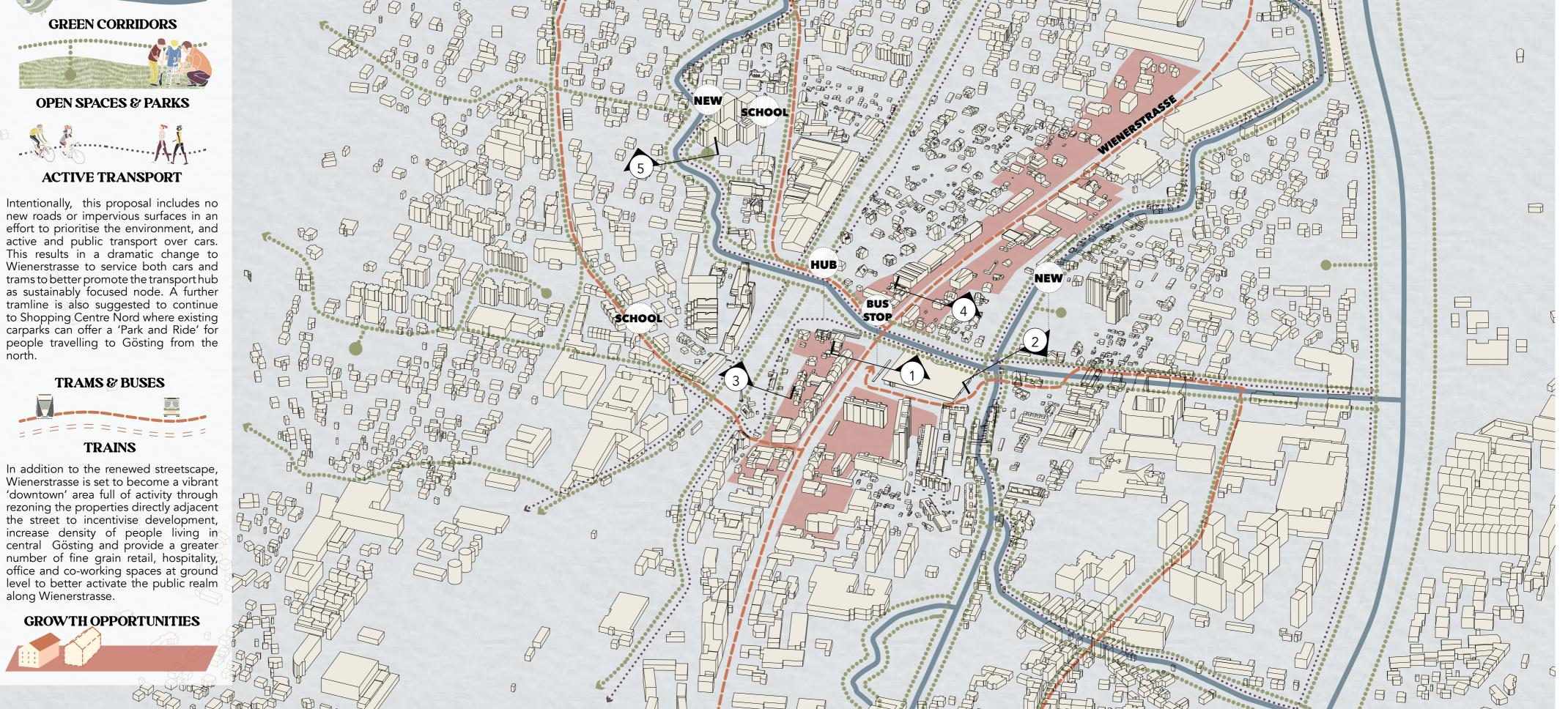
as a catalyst for renewing the connective tissue across Gösting, new courses or biodiversity links to create circulation routes between key methods of enable sustainable mobility and movement of people, sites that prioritise active and public transport and compliment a highly liveable neighbourhood. .

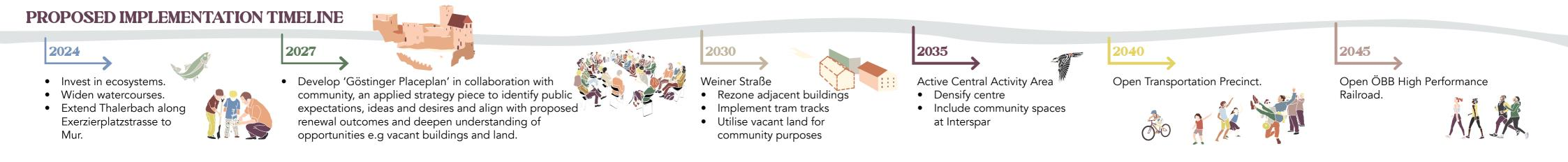
Unlike the rest of Graz, growth in Gösting has remained stagnant over Assessing the functions and potential contributions that particular the last three decades. Identifying targeted growth areas will enable areas of development to house future generations and diversify urban transformation opportunities exist and how to most appropriately form, whilst maintaining and respecting the historical built fabric.

buildings and spaces could make to the urban fabric will identify where increase density and revitalise the urban fabric.



1000 100 200 300 **MOBILITY & MOVEMENT ISOMETRIC DRAWING** 1:4000 Proposed green corridors, mostly centred around Gösting's improved waterways, are to form the primary movement paths for pedestrian and cycling activity, as well providing crucial biodiversity SHOP NORD connections throughout the district. PARK The green corridors provide activated linkages between important locations RIDE like schools and the transport hub, as well as connecting the districts open public spaces from the hiking trails of Plabutsch through to the Mur. This proposal includes new public open spaces at the gardens of Schloss Gösting, a space behind the NEW Volksschule along Thalerbach and the vacant field along the Muhlgang. WATERWAYS FD \Box





ACTION AREA 01

ACTION AREA 03

Food management and greening projects. Create self regulating natural areas. Lush connections and spaces for active transport.

Tie together the fragmented urban pattern by embedding it into a network of publicly shared green open space along the water courses.

ACTION AREA 02

Set a plan ensure protection of unlisted historic houses and natural areas that should become reserves and built form regulations that establishes framework for future sensitive and sustainable growth.

Construct tram track, train line, transportation hub and restructure Community directed renewal to ensure approritate densification at Interspar to all act as new connective node at heart of district to human scale to produce lively streets for living, working, making facilitate sustainable mobility and movement of people, goods, and learning. Enable utilisation of underutilised or vacant sites. knowledge, energy and waste.

ACTION AREA 04





ACTION AREA 05

LT140Graz (AT)

CURATE AND COLLABORATE WITH COMMUNITY

CELEBRATE PUBLIC LIFE

Empower the entire community in directing renewal outcomes to foster key areas of Göstingw will enhance both social and physical cohesions collective support and ensure revitalised urban fabric encapsulates a across the suburb. Curating identities through a 'place-based' approach diversity of offerings for living, working, making and learning. Utilising local resources, knowledge and investment to transform the ensure individual places connect to the bigger whole.

for each milieu and working in collaboration with the community will

Promoting an activated public realm with a diverse range of inter- lively activated centre as a destination for all. Providing meaningful connected spaces for people to mingle and enjoy will provide a connections between old and new residents that will stimulate exchange welcoming and inclusive environment for locals and guests in Gösting. and grow the social cohesion of the area, which will encourage further Celebrating the area's renewed identity will further establish the implementation of the overall development strategy.



WIENERSTRASSE

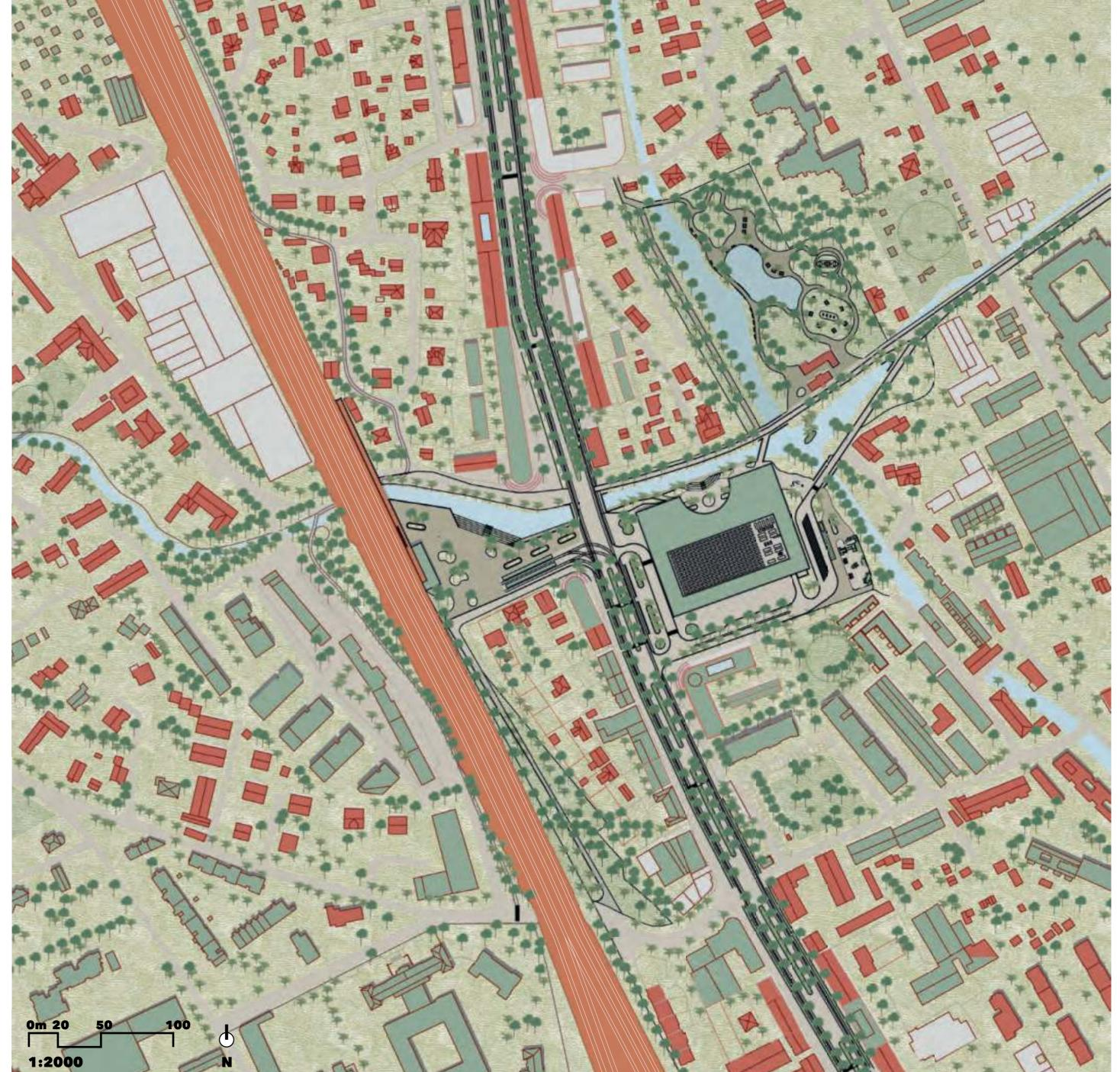
The proposal aims to make a very deliberate change to the face and character of Wienerstrasse. Through a series of interventions we envision Wienerstrasse becoming a vibrant 'downtown' for public life to play out.

and provide a greater number of fine grain retail, hospitality, office and co- working spaces at ground level to better activate the public realm. Growth opportunities are prioritised for this area to Gösting from the north. as it will have the least impact on existing natural character of surrounding peri-urban form, furthermore many of the buildings in this areas are noted as being in poor condition and needing renewal. Through developing a central activity area, Gösting will begin to present a much more

forward facing identity, one that will entice visitors to come and spend time in the area. In addition to this we propose that Wienerstrasse

begins to service both cars and trams as a area where it's wide street width can provide measure of prioritising the environment, and excellent conditions and a collection of places active and public transport over private car usage. We wish to ensure no new roads or impervious To achieve this we propose rezoning the surfaces are produced at the expense of natural properties directly adjacent the major road to habitat and existing buildings to produce a incentivise development with a requirement for new tramline. This will further promote arriving active ground floor uses. This will both increase at the Transport Hub and travelling through the density of people living in central Gösting Gösting with sustainable transport methods. A further tramline is also suggested to continue to Shopping Centre Nord where existing carparks can offer a 'Park and Ride' for people travelling

The goal is to produce and support a vibrant assets and the predominant neighbourhood 20 minute neighbourhood with a centre that is not overrun by cars, which includes appropriate densification at human scale and a renewed streetscape that produces a lively area for living, working, making and learning.



SITE PLAN

ROOF UTILIZATION

OPEN SPACES & PARKS

.....

Facilities provided

SOLAR PANELS Create energy communities. Sharing

green electricity.

GREEN ROOFS Living architecture. Biodiversity and microclimate from the street to the roof.

ACTIVE CORNERS

100.6 100.6

The "round corner" for better visual relations and small plazas along Wienerstrasse.

TYPOLOGIES AND DENSITY

KG+WA (EA)	Multi use building types to activate the ground and allow urban living.
FAR 2	Maintain fine-grainedness. Soft den- sification.
3,4-6 Levels	Avoid building large new blocks.

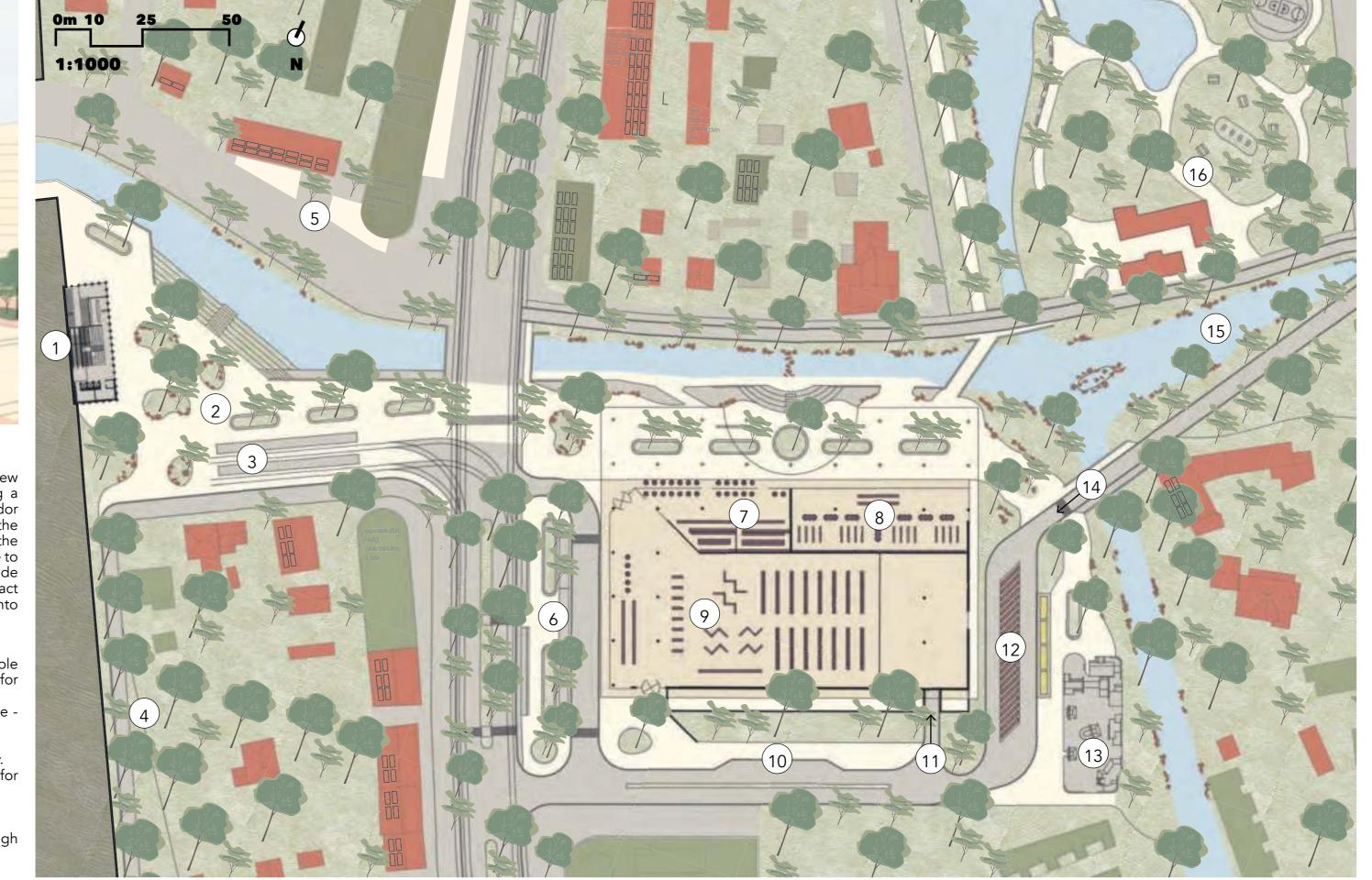
WIENERSTRASSE

NEW PROGRAMM ON

APPROACH TO GÖSTING'S MILIEUS

This approach will centre on research, consultation and advocacy as place specific outcomes are to be developed in collaboration with the community. We acknowledge that Gösting is a district comprised of a number of different milieus, each with their own distinct character, constraints and opportunities. To adequately address the complexity of such different conditions we propose to develop a 'Göstinger Placeplan' that would identify a specific vision for each defined milieu and incorporate how the objectives of the overall strategic proposal can relate to that place. Our current proposal describes high level, masterplanning principles that will effect each of the milieus and aim to collectively improve the amenity and well-being of the entire area. A more

granular approach is required for identified areas, such as around the Gründerzeit Villas, allotment gardens and typical residential streetscapes, however this is best undertaken in collaboration and through consulting with the community to gain support for the objectives and to identify areas that require additional consideration. It will further introduce us to the local heros, the 'lazy land', existing community networks and potential issues that aren't observable through a typical spatial or architectural response. It will also allow support to be expressed for unlisted historical houses, natural areas that should be formally protected and built form regulations to establish a framework for future sensitive and sustainable growth with the backing of the wider community.





TRANSPORTATION HUB & INTERSPAR

We envision the Transport Hub and central Gösting to act as a connective node that facilitates footprint remain available to the supermarket, the existing structure and basement carpark will

- remain however, hospitality spaces and a new library will front on to a public plaza facing a sustainable mobility and movement of not only widened Thalerbach providing a green corridor people, but also goods, knowledge, energy that connects the Transport Hub through to the and waste. As such, along with the construction new centrally located public park. The rear of the of the Transport Hub, we also propose to site should be reconfigured to give back space to restructure the Interspar site to diversify the the community and the roof renewed to include range of program available to the community in a wide array of PV and greening to reduce impact this location. Half of the existing ground floor on waterways and provide solar power back into the grid.
- 1. Train Station with bike strorage, hospitality and convenience stores and public toilets.
- 2. Open plaza to train station facing onto tree canopy.
- 3. Tram Stop. Double ended trams proposed to 10. Short term pickup / drop off zone. decrease spatial impact on public realm.
- Available to active transport only.
- 5. Ground floor retail / hospitality facing waterfront providing activated streetscape.
- 6. Bus Stop to replace existing car park.
- 7. Hospitality Offerings located under existing Spar building.

8. Community Library to include bookable meeting rooms and a range of spaces for study, work and leisure. waterfront. Shade provided with extensive 9. Reorganised Interspar. Half of previous size remaining significant 3800m². 11. Entry to basement carpark from south only. 4. Green corridor leading to high school. 12. Revised loading zone to include space for community recycling drop off area. 13. Skate Park. 14. Redirected bus route. 15. Extension to Thalerbach to continue through to the Mur. 16. New Public Park.